#### PROPOSED MIXED USE DEVELOPMENT FOR

### **ASHRAI INFRA**

AT TECHZONE IV GREATER NOIDA WEST



#### VISION

With the world facing environmental challenges on an unprecedented scale, there is a surging global consciousness for sustainable development. ASHRAI group is committed wholeheartedly to this vital need. ASHRAI comprises a proud team that has years of experience in delivering projects and is well ahead of others in terms of planning, architecture, quality and design.

#### MISSION

Simply put, ASHRAI has a mission that strives for excellence culminating in every aspect of its character, ethics and way of doing business. The organisation firmly believes in achieving brilliance through true professionalism and cutting edge technology. ASHRAI puts all its energy in delivering true value to its customers and a generous positive return of investment.





#### TRUE FACE OF EMERGING INDIA

The world is talking about India and it's unrelenting quest towards soon becoming a global superpower. Lifestyles are changing and so are the Indian citizens, who continue to demand more from life, in keeping with their global aspirations. ASHRAI recognises this changing face of the Nation and is proud to present this project which is envisioned to be one of the finest Retail & Technology Services Hub in India with breathtaking landscapes featuring green Boulevards, Water Creeks and truly International High Street Retail, F& B, IT/ ITEs office space. ASHRAI is now proud to unveil its finest jewel in the crown, the highly exclusive Golden Grande. Life truly gets eternal.













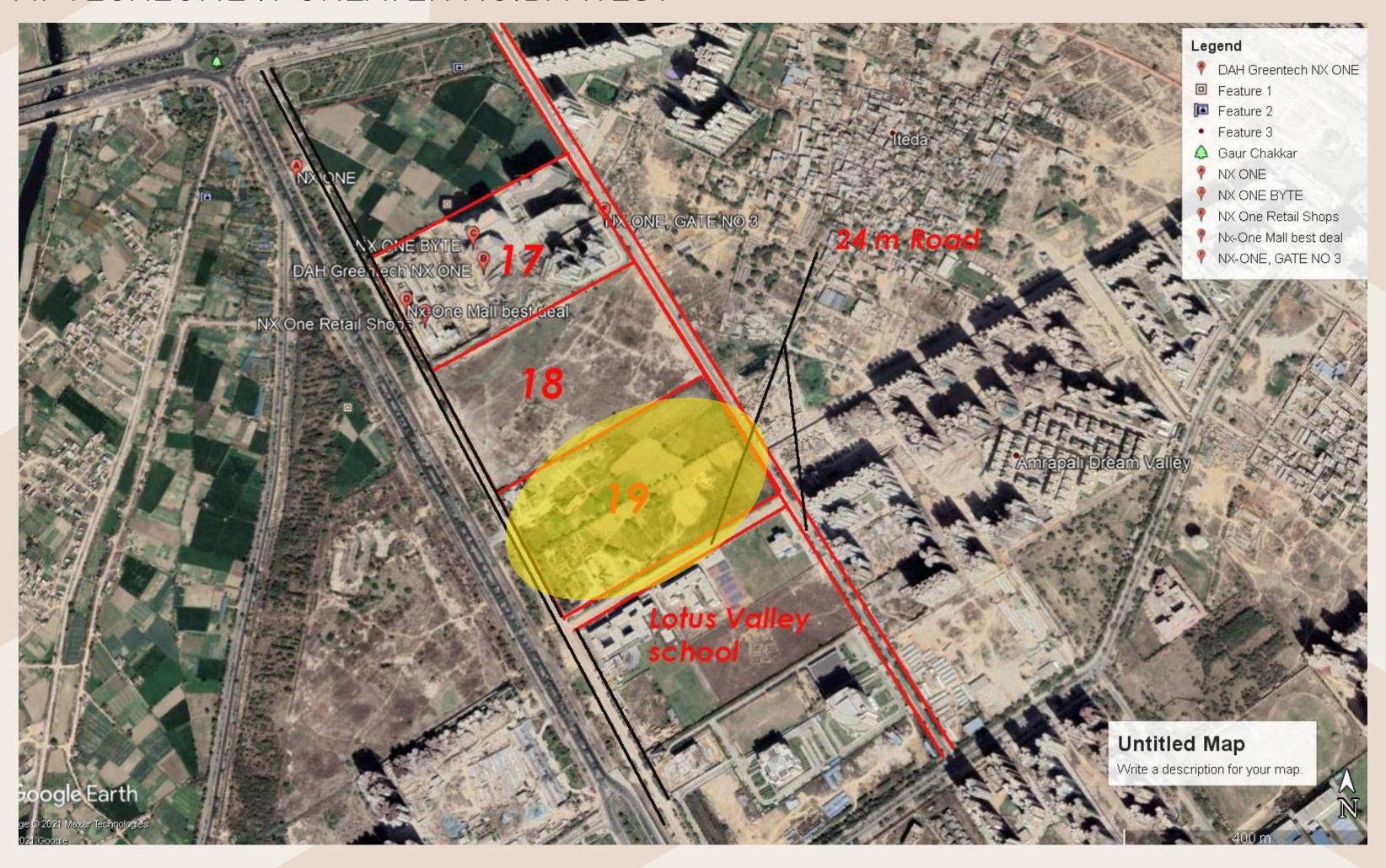
#### LANDSCAPING THE FUTURE



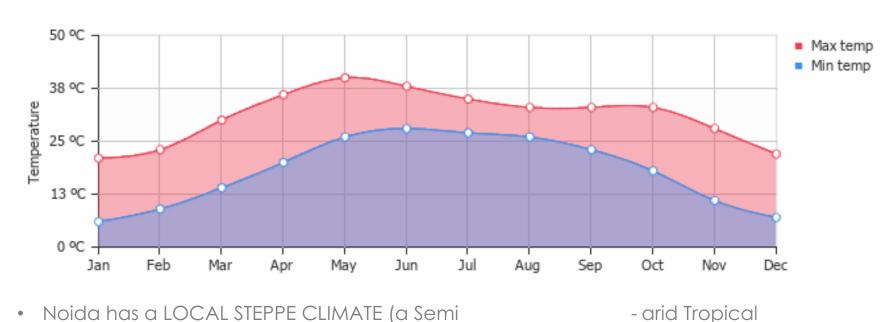


### PROPOSED MIXED USE DEVELOPMENT FOR ASHRAI INFRA AT TECHZONE IV GREATER NOIDA WEST





#### PROPOSED MIXED USE DEVELOPMENT FOR ASHRAI INFRA AT TECHZONE IV GREATER NOIDA WEST



 Noida has a LOCAL STEPPE CLIMATE (a Semi Climate)

• The average annual temperature is 24.6 ranging from 32.9 °C to 13.5 °C.

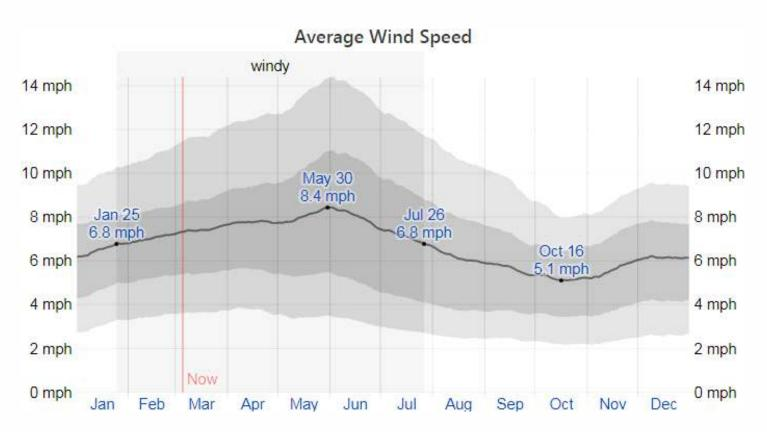
Average Monthly Rainfall rain 14 in 12 in 10 in Aug 4 8 in 6 in 4 in Feb 13 2 in 2 in 0 in Jun Jul Oct Jan Feb Mar May Nov Dec

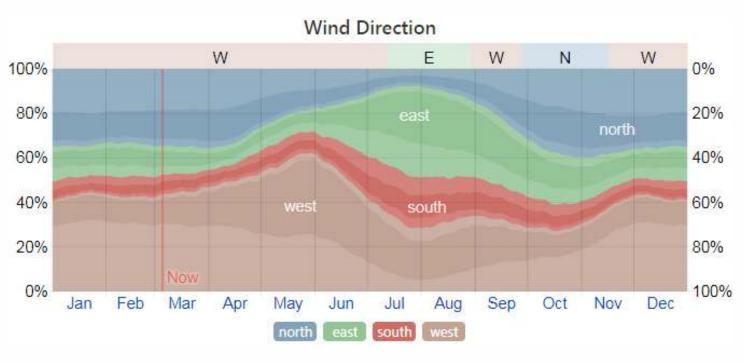


° C with extremes

The rainy period of the year lasts for **9.4 months**, from January 8 to October 19, with a sliding 31-day rainfall of at least 0.5 inches. The most rain falls during **the 31 days centered around August 4**, with an average total accumulation of 7.1 inches.

The muggier period of the year lasts for 5.0 months, from May 20 to October 21, during which time the comfort level is muggy, oppressive, or miserable at least 25% of the time. The muggiest day of the year is August 16, with muggy conditions 99% of the time.

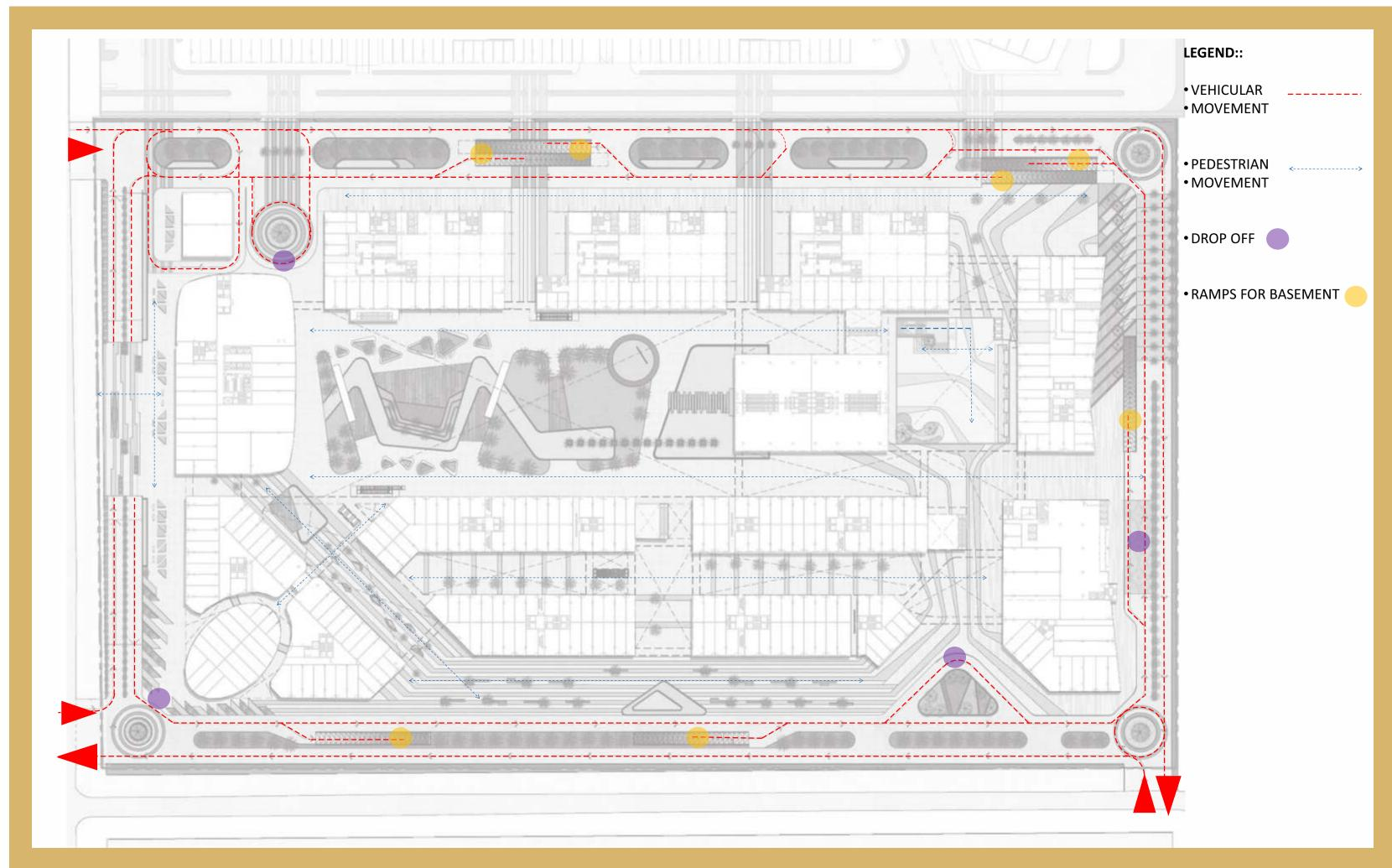




#### WIND ANALYSIS

The windier part of the year lasts for 6.0 months, from January 25 to July 26, with average wind speeds of more than 6.8 miles per hour. The windiest day of the year is May 30, with an average hourly wind speed of 8.4 miles per hour. The calmer time of year lasts for 6.0 months, from July 26 to January 25. The calmest day of the year is October 16, with an average hourly wind speed of 5.1 miles per hour.





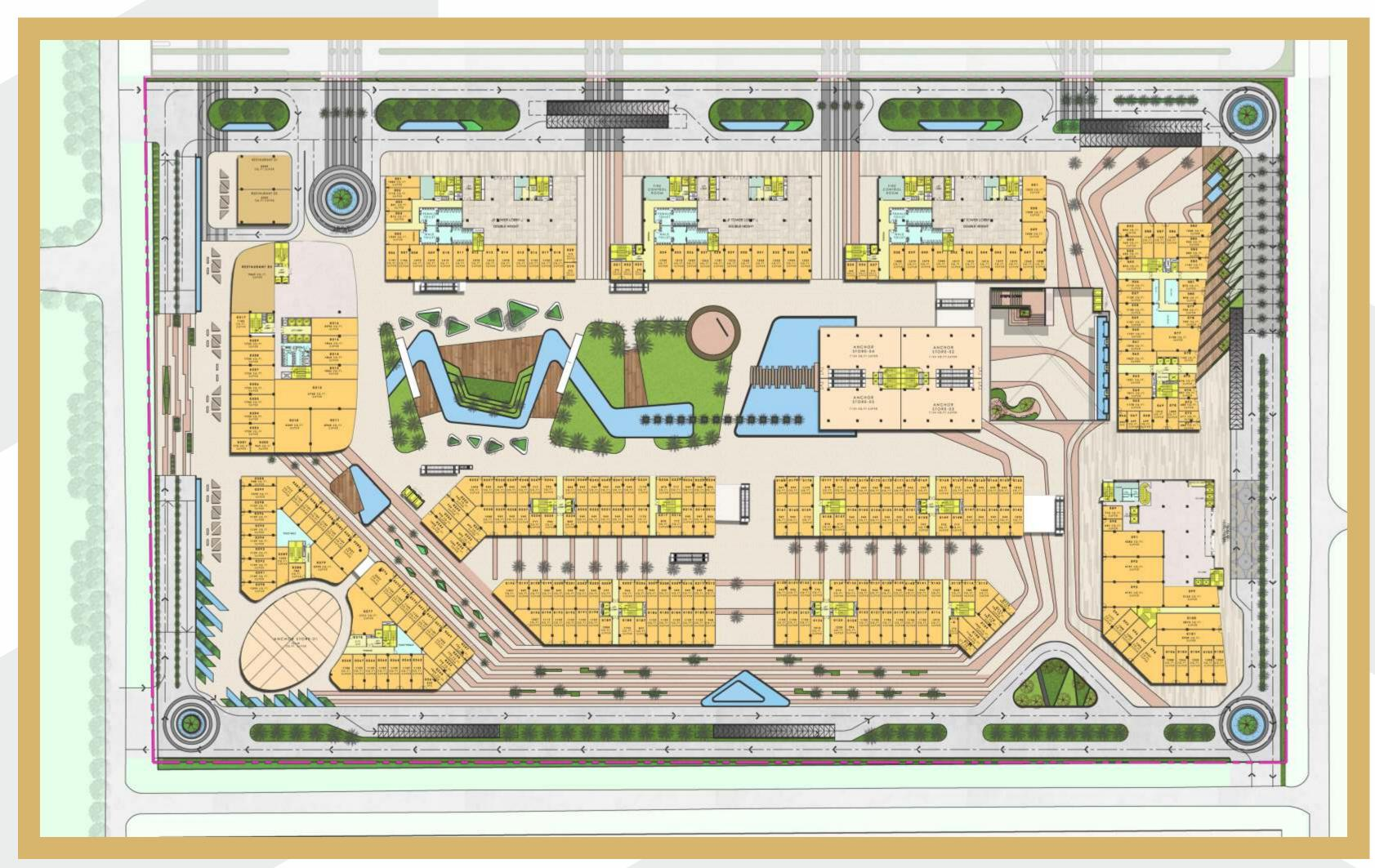
#### SOLAR ORIENTATION





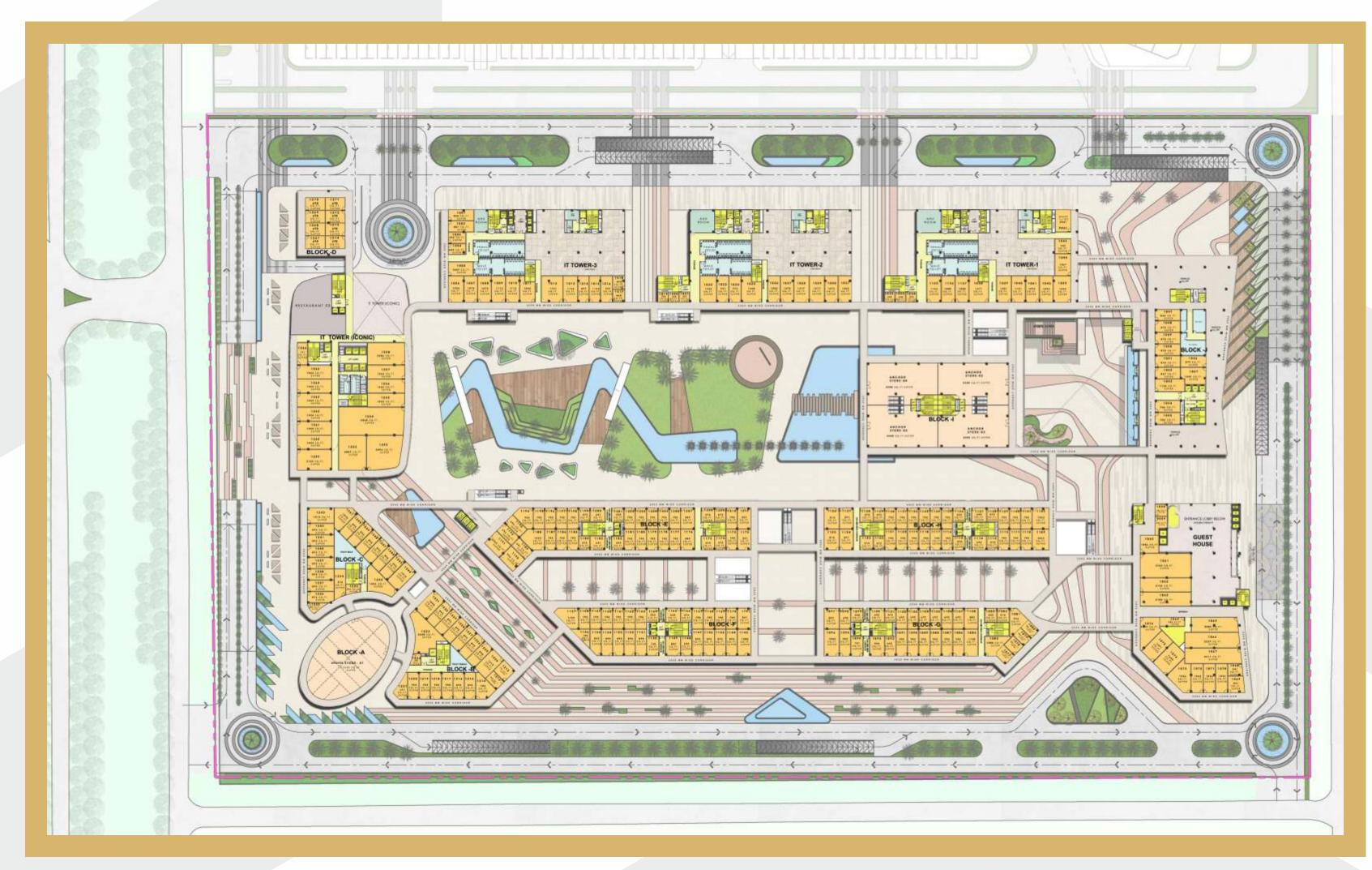
# ARCHITECTURAL FLOOR PLANS





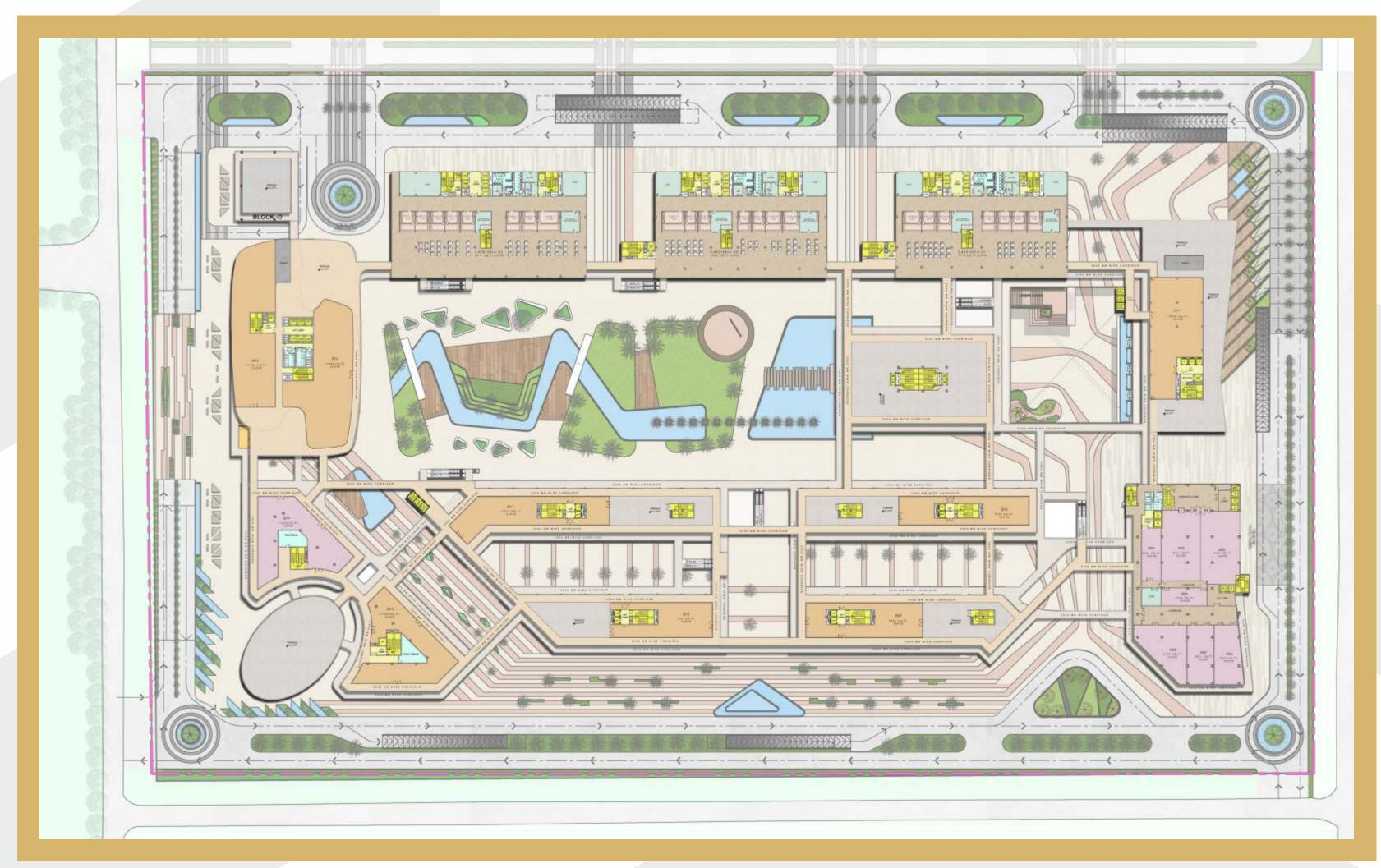
GROUND FLOOR PLAN





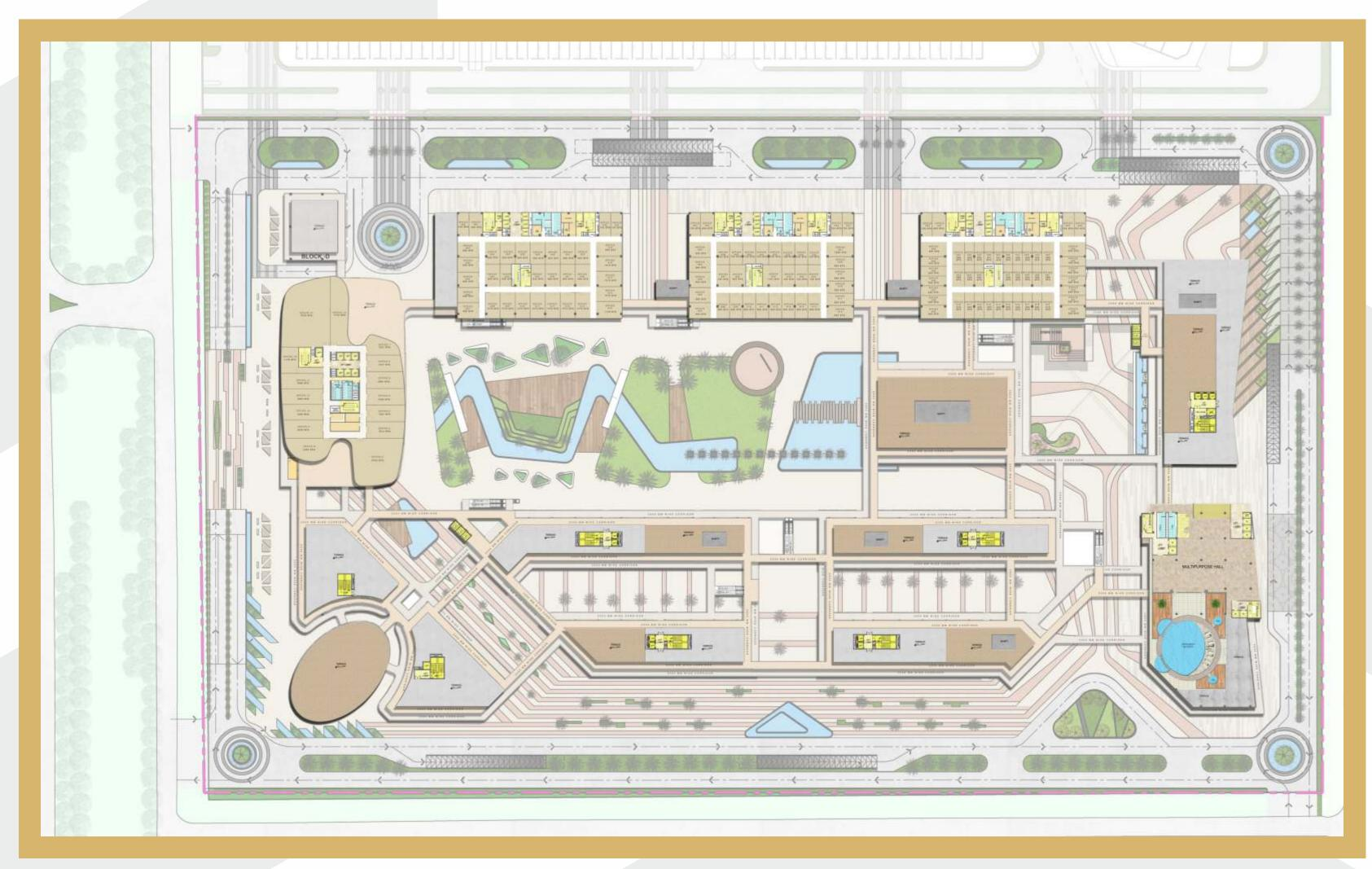
FIRST FLOOR PLAN





SECOND FLOOR PLAN





THIRD FLOOR PLAN

# ITTOWERS FLOOR PLANS





3RD, 4TH, 6TH TO 8TH,10TH TO 12TH,14TH TO 16TH,18TH TO 20TH, 22ND TO 24TH & 26TH TYPICAL FLOOR PLAN

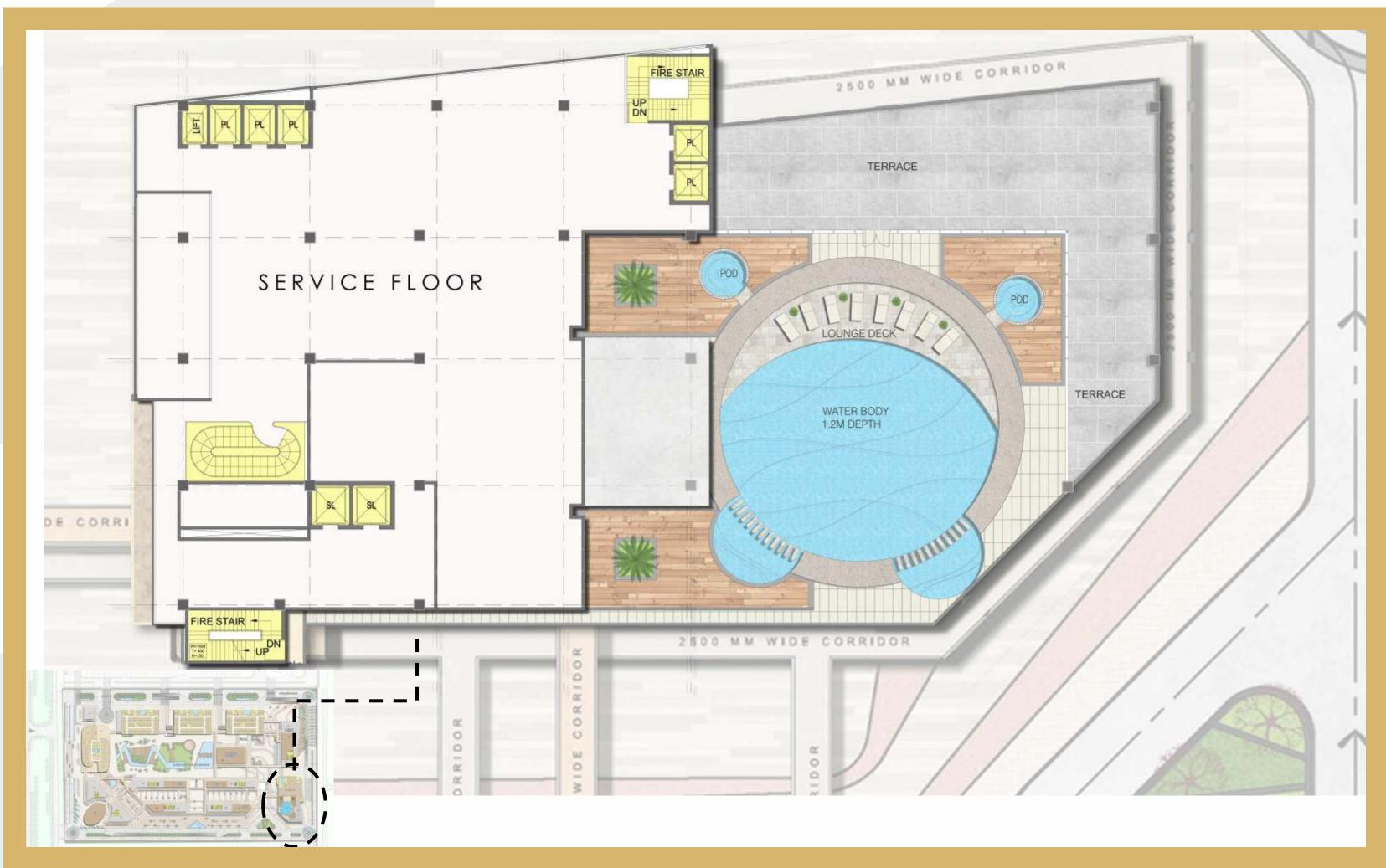






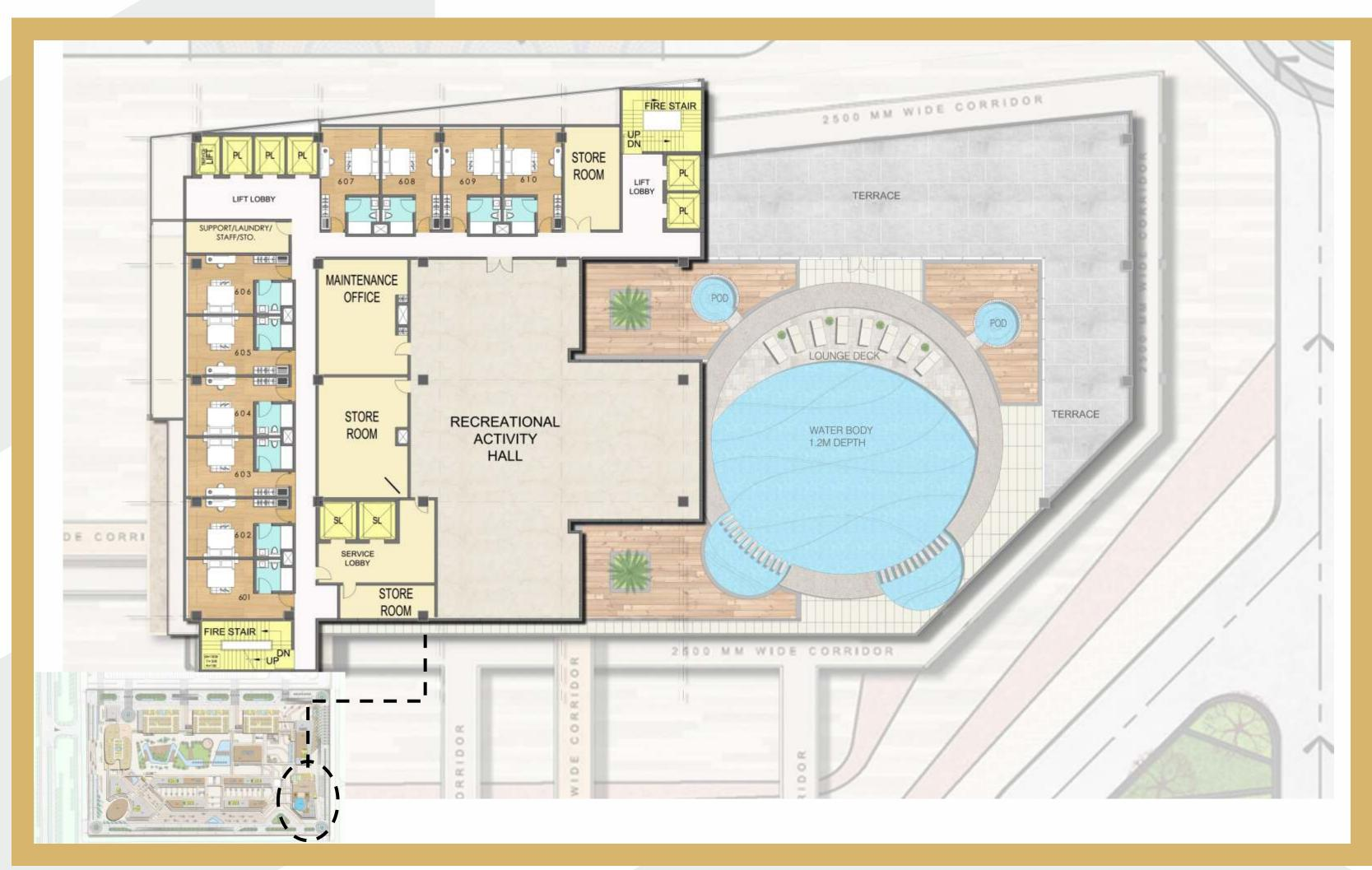
# HOTEL BLOCK FLOOR PLANS



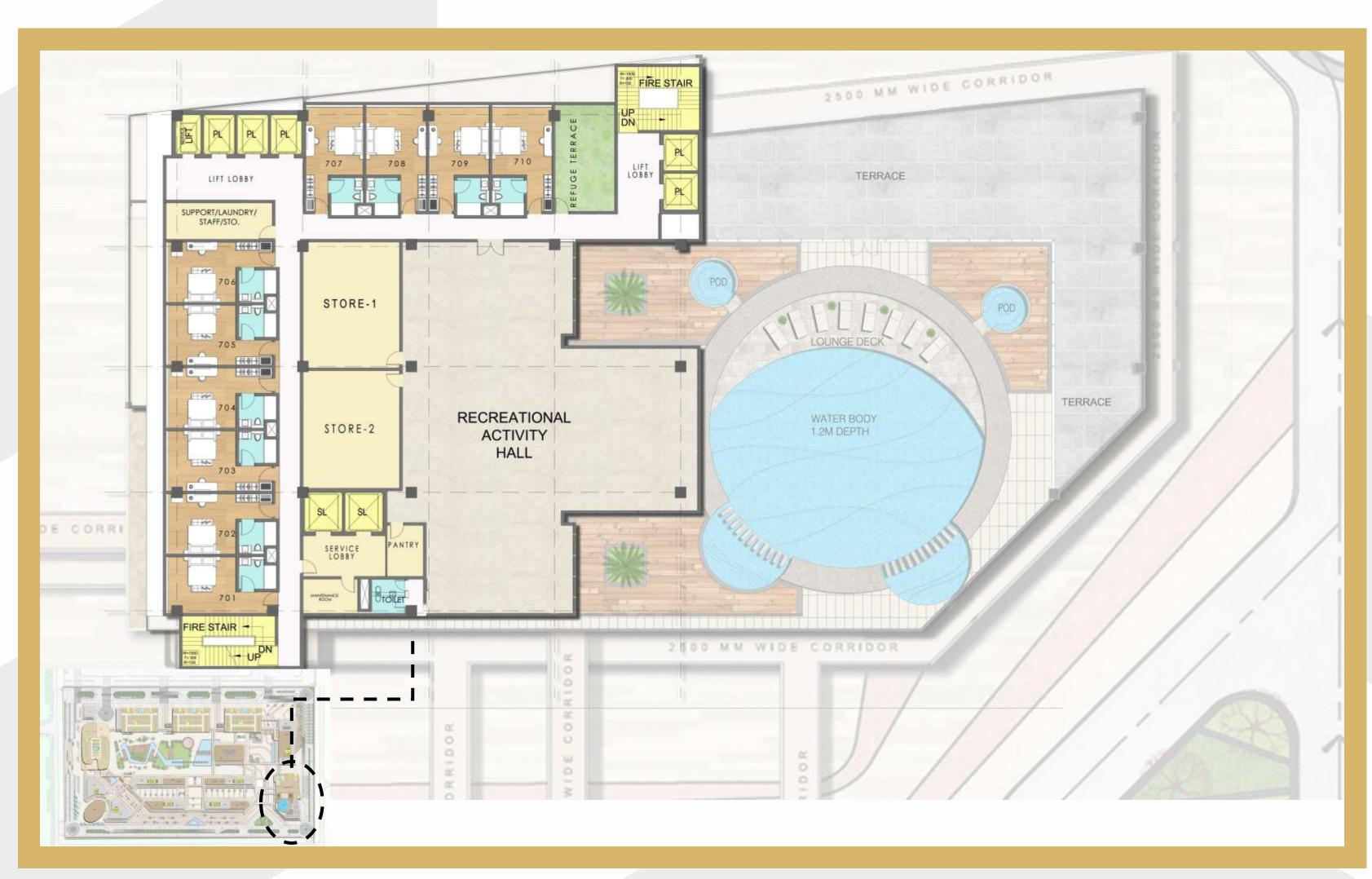


5TH SERVICE FLOOR PLAN

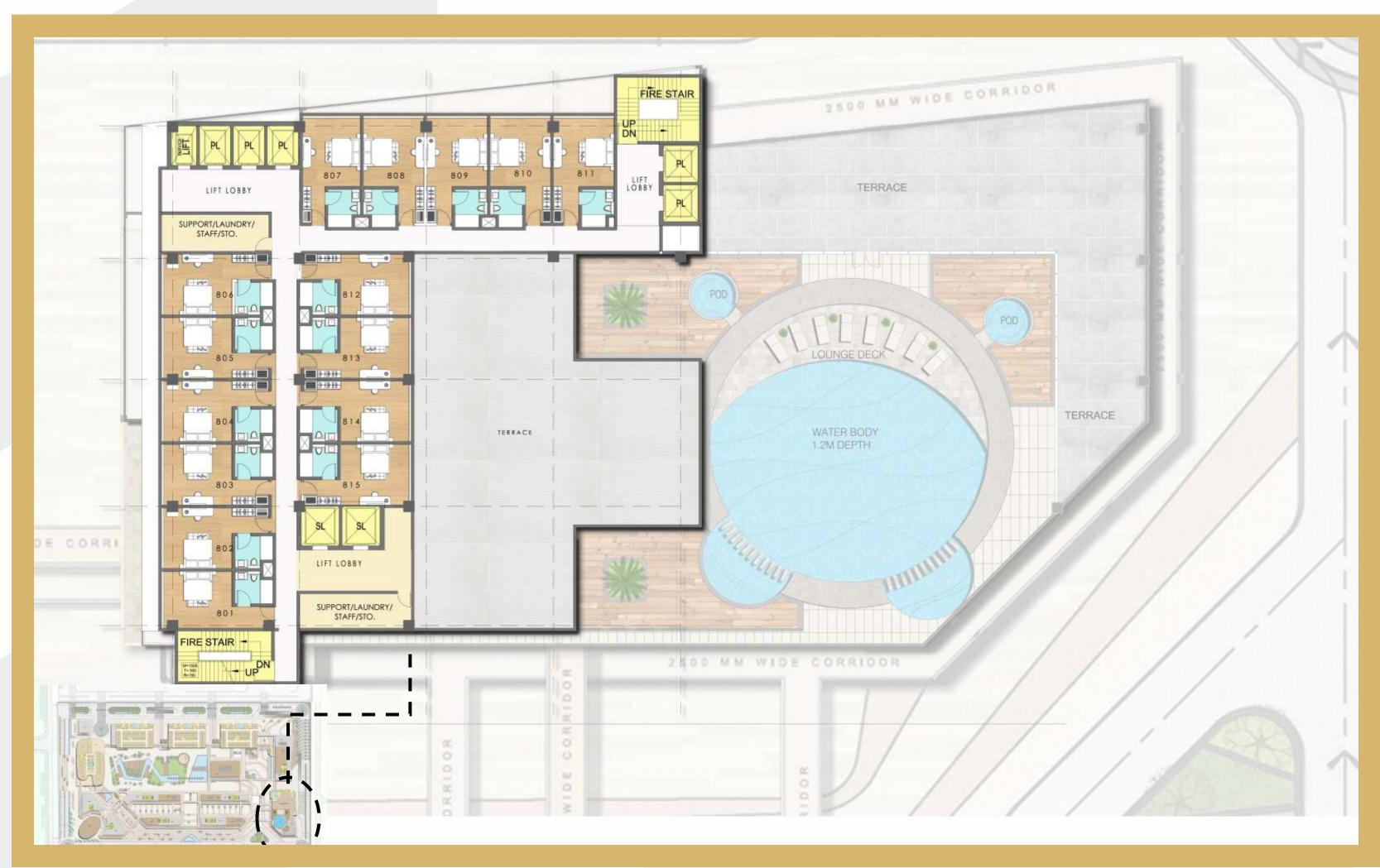




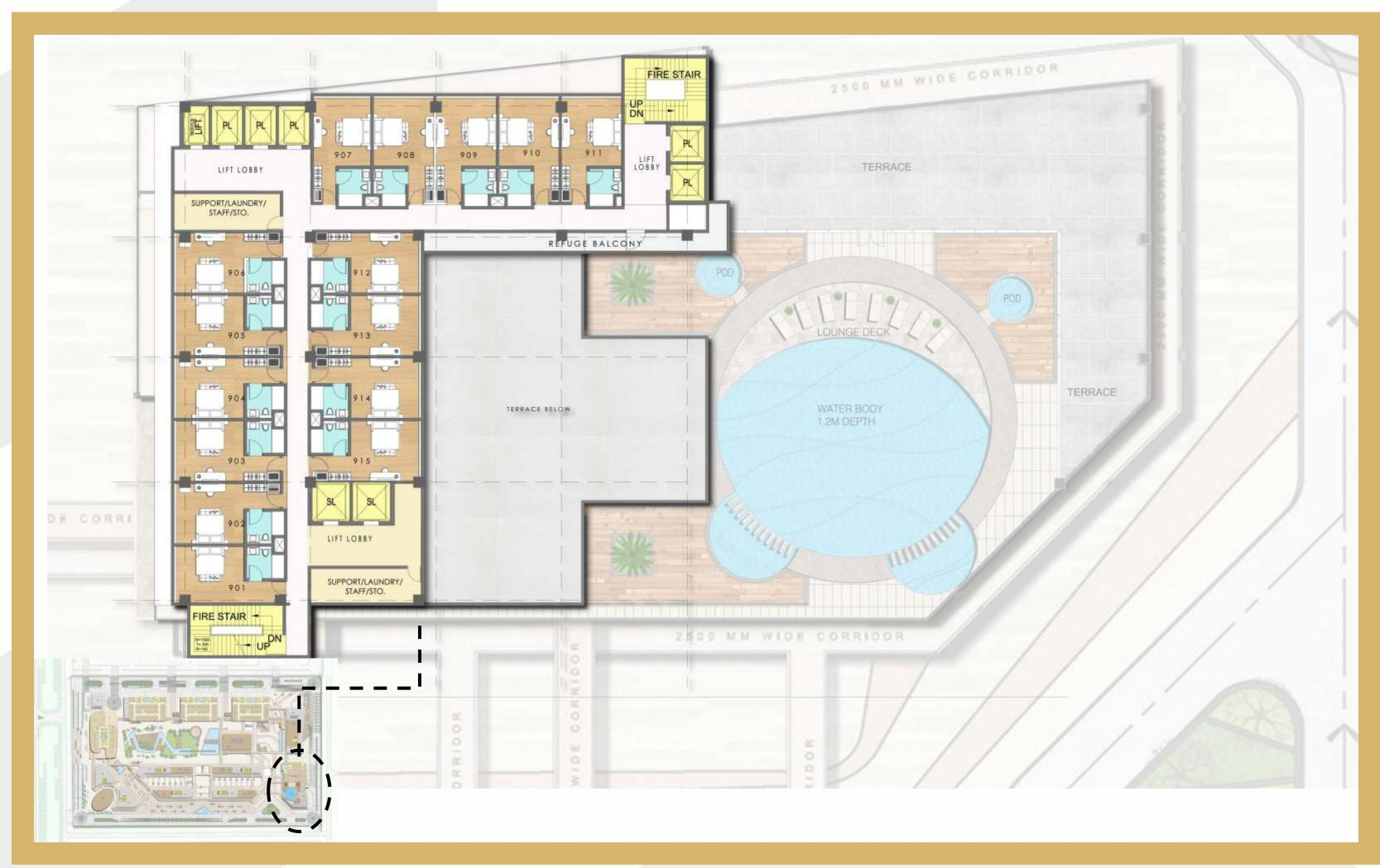




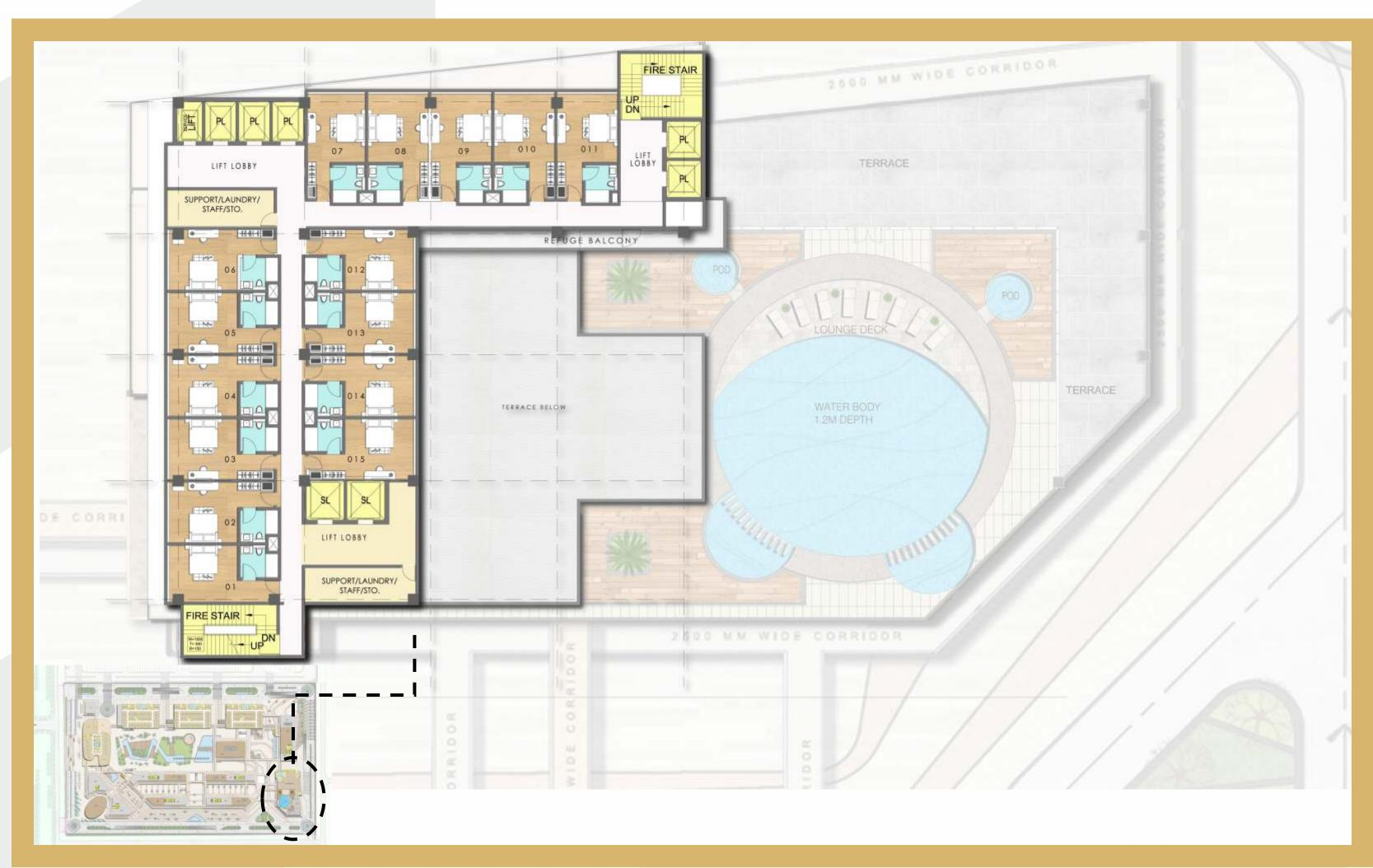














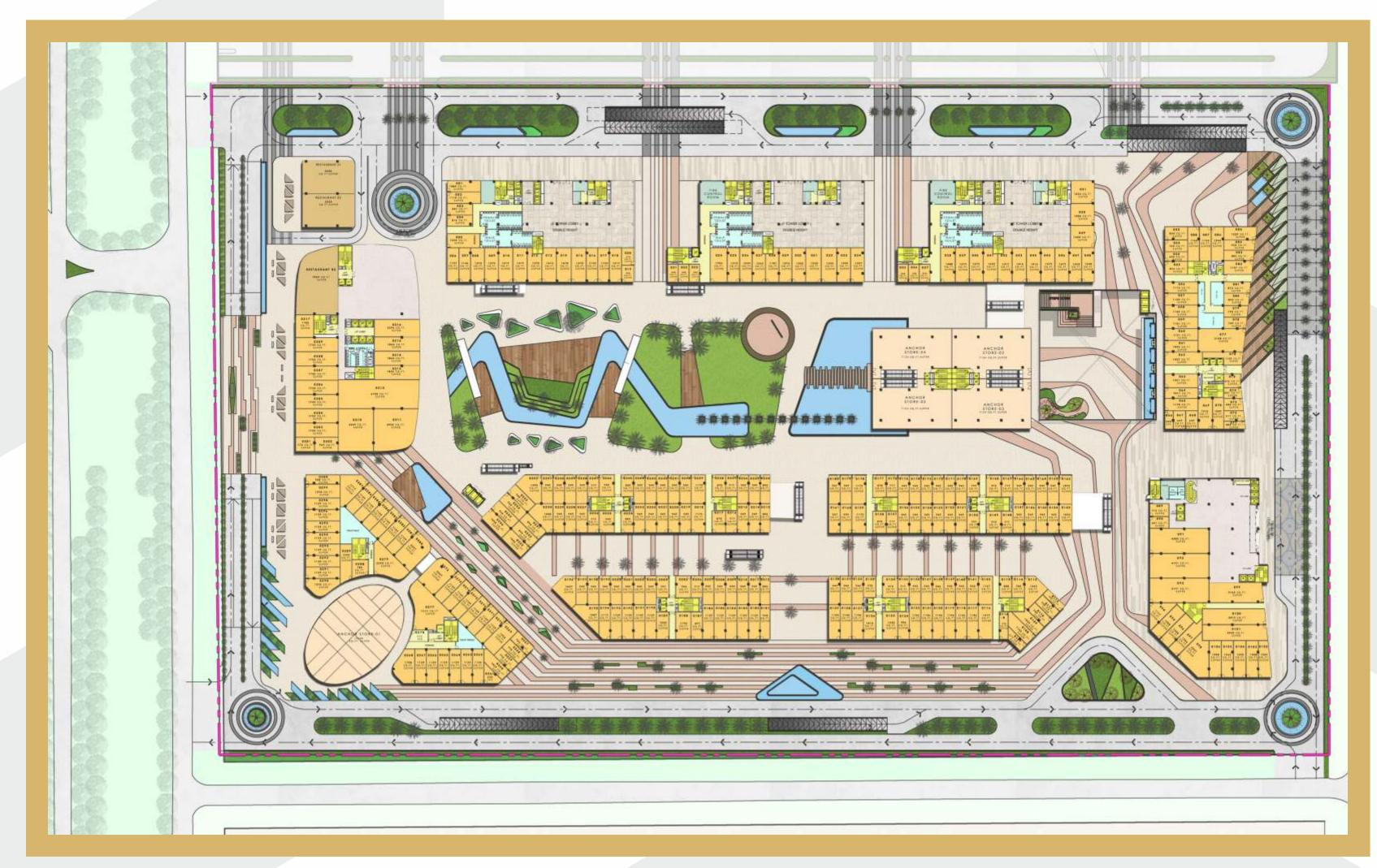






## LANDSCAPING INTENTS & INSPIRARTIONS










CENTRAL EVENTS PLACE













FOOD COURT







DRIVE IN DINING FOOD TRUCK












DROP OFF ROUNDABOUT








CONTINUOUS CENTRAL SPINE WITH WATER FEATURE









AMPHITHEATRE WATER FEATURE WITH CASCADE





REFLECTION POOL









PEDESTRIAN STREET

